What's a geopark?

A geopark is a single, unified geological area where sites and landscapes of international geological significance are managed with a holistic concept of protection, education and sustainable development. A UNESCO Global Geopark uses its geological heritage, in connection with all other aspects of the area's natural and cultural heritage, to enhance awareness and understanding of key issues facing society on this dynamic planet of ours.

(Source: UNESCO)

What's a geosite?

A geosite is an "area" encompassing anywhere from a few square metres to several square kilometres that is of geological and scientific importance and whose geological nature (mineral, structural, geomorphological or physiographic) is exceptional for one or more reasons (valuable, rare, vulnerable or threatened).

(Source: MERN)

The Percé UNESCO Global Geopark

The entire territory covered by the Greater Percé is recognized by UNESCO: along the coast, from Prével to Cap-d'Espoir, through the Bougainville and Val-d'Espoir lands, not to mention the territory occupied by the Île-Bonaventure-et-du-Rocher-Percé National Park.

While most of the Geopark's activities and attractions are located in the village center, the Geopark's core mission is to provide a wider range of touristic experiences throughout the territory.

Campers, outdoor recreation and geology buffs, adventure and thrill seekers: a world of delights and discoveries awaits you in Percé!

Safety Precautions:

- · Before leaving, check the weather forecast
- Wear appropriate footwear and clothing
- Bring water and food · Ideally, if you plan on walking, do it during daylight hours and carry a flashlight if you plan on walking after dark
- Stay on the trails to avoid trampling vegetation
- · Do not feed wildlife
- Wear brightly-coloured clothing during the hunting season (fall)
- · Dispose of your trash in the designated areas
- · Keep pets on a leash
- · Camp fires are prohibited
- Smoking is prohibited on trails
- Be careful, the secondary roads leading to Mont Sainte-Anne, the Grotto and Mont Blanc are also used by motor vehicles.

LEGEND:

Zip-line



† ₩ashrooms

Suspended glass platform

Geopark entrance

? Tourist information office

Terrestrial geosites

(P) Parking lot

Shelter

---- Road ---- Unpaved road

----- Railroad Watercourse

(T.1) Crevice (crevasse)

Site geoposition: 48°31'58.81"N 64°15'1.16"W Elevation 309 m.

Getting there: Three hiking trails lead to this site. Interest: This large rock cleft is a fine example of the geomorphological event found in Percé.



1: 10 000

200

The Grotto (La Grotte) Site geoposition: 48°31'35.21"N 64°14'2.07"W Elevation 151 m. Getting there: By a dirt road or by a trail. Interest: Gorge featuring a waterfall in a spiritual setting.

Village of Percé's trails and geosites

De la C

'de Coupe trai/

MONT BLANC

Des Sources trail

CREVASSE



Roland's Table (Table à Roland) Site geoposition: 48°31'13.64"N 64°14'3.93'O Elevation 318 m. Getting there: Just follow the Belvédères trail to the summit of Mont Sainte-Anne. Interest: One of the geopark's highest points. combining geology and ancestral symbols.



The Magic Forest (Forêt Magique) Site geoposition: 48°31'22.16"N 64°13'41.74"W

LA GROTTE

MONT STE-ANNE

Getting there: Trail starts at the base of Petit Mont Sainte-Anne. Interest: Forest featuring twisted trees, remarkable for its history and fantastic atmosphere.

des falaises trail

Des Belvédères trail

Ja Grotte Road



Bottomless Cave (Trou Sans Fond) Site geoposition: 48°31'18.42"N 64°13'35.90"W Getting there: On Petit Mont Ste-Anne Interest: Underground cavity in which the dissolution process can be observed



PETIT MONT STE-ANNE



100 200



Percé Church (Église de Percé) Site geoposition: 48°31'32.12"N 64°12'58.38"W

MONT SAINTE-ANNE, MONT BLANC

600 m

2.5 kms

1.7 kms

500 m

1.1 kms

1.1 kms

900 m

1.2 kms

2.5 kms

Difficulty

Easy

Easy

Easy

Easy

Easy

Easy

Easy to

terrain

Easy to

intermediate

Easy

intermediate

Easy, one short

section of rough

Easy to

intermediate

AND PIC DE L'AURORE TRAILS

Des Arpenteurs

Des Belvédères

Sainte-Bernadette

Des Pieds Croches

De la Grande Coupe 2.4 kms

Percé

De la Crevasse

Boucle de la

De la Grotte Road

Des Falaises

Forêt Magique

Des Sources

Saint-Michel

Getting there: Parking in front of building

Interest: Local stone building, combining history and culture.



Logan Park (Parc Logan) Site aeoposition: 48°31'23.8"N 64°12'40.42"W Elevation 11 m.

Getting there: In the village core. Interest: Site dedicated to William Logan, founder of the Geological Survey of Canada.









or www.geoparcdeperce.com/camping (Recommended): 418-782-5102 Reservations: Camping Baie de Percé only

116-287-814 :noitemaoinl 180 Route 132 West, Percé Geoparc Welcome center:

contact@geoparcdeperce.com www.geoparcdeperce.com

> Visit our website for details. Open year round



НОЕЕ ІИБООВ РГАУСВОИВ MOUNTAIN SIDE ZIP-LINE

200 METRES ABOVE SEA LEVEL BREATHTAKING OVERHANGING SUSPENDED GLASS PLATFORM

> IN PRE-INSTALLED TENTS FOUR-SEASON CAMPING

18 KMS OF TRAILS AND NUMEROUS SCENIC VIEWPOINTS 23 CATALOGUED & DOCUMENTED GEOSITES

WULTIMEDIA EXPERIENCES(TEKTONIK & GLUSKAP)

Do at the Geopark What's to See and









Interest: Largest wetland on the Gaspé Peninsula, exceptional

Petrified Wood

the Crevasse.

Malbay Barachois

(Barachois de Malbaie)

48°36'21.0"N 64°18'01.0"W

132 towards Gaspé for about

Vantage point: Lookouts along

the Grande Coupe trail and near

Getting there: Site: Take Highway

Site geoposition

(Bois Fossilisé) Site geoposition: 48°33'06.0"N 64°17'15.5"W

Getting there: By the Coin-du-Banc beach, easier access at low tide, a 30-to 60-minute walk

Interest: Petrified wood found in the conglomerate



Fishermen's Harbour (Havre aux pêcheurs)

Site geoposition 48°32'46.66"N 64°16'13.25"W Getting there: A 30-to 60-minute walk along the beach from Fishermen's Harbour, easier access

Interest: Youngest sedimentary rock formation on the Gaspé Peninsula.



Dawn Mountain Peak (Pic de l'Aurore)

Site geoposition 48°32'10.69"N 64°14'16.45"W Elevation 127 m

Getting there: By boat or via the lodging establishment, Au Pic de

Interest: This spot overlooks the sea from the top of a spectacular cliff known as the Muraille (The Wall).



Barre Cape - Three Sisters (Cap Barré – Trois Soeurs)

Site geoposition: 48°31'53.48"N 64°12'58.91"W Elevation 36 m

Getting there: Only by boat. Interest: Rock outcrops similar in composition to Percé Rock.



Mont-Joli Cape (Cap du Mont Joli) Site geoposition

48°31'28.50"N 64°12'18.64"W Elevation 9 m

Getting there: Admission Fee to the promontory; the beach of Anse du Nord offers a view of the cape. nterest: Remnants of the Ice Age can be found on this site.



Site geoposition: 18°31'21.08"N 64°12'30.30"W Elevation 12 m

Getting there: Visible from the wharf and the sea; danger: risk of rock

Interest:Cape located in the heart of the village, along the Mont Sainte-Anne fault.



Leroy's Fault (Faille Leroy) Site geoposition

48°30'49.6"N 64°13'10.6"W Getting there: Just follow the sand and pebble beach west of the Riôtel. Interest: Fault showing boulder



White Cape (Cap Blanc)

Site geoposition 48°30'4.99"N 64°13'6.35"W Flevation 11 m

Getting there: By boat. Interest: Majestic cape featuring a lighthouse and white cliffs.

Geosites: 🔘 Sépaq Parc national de l'Île-Bonaventure-et-du-Rocher-Percé



Percé Rock (Rocher Percé) Site geoposition: 48°31'25.46"N 64°11'55.22"W Elevation 90 m.

Getting there: Visible from cruises to Parc national de l'Île-Bonaventureet-du-Rocher-Percé. Interest: The region's iconic

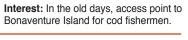
landmark, rich in fossils and history. us to walk along the Percé Rock and the Mont Joli. Each year



Butler's Cove (Anse à Butler) (National park visitor center) Site geoposition: 48°30'09.88"N

Getting there: Take the cruise ferry to Parc national de l'Île-Bonaventureet-du-Rocher-Percé.

64°10'25.78"W





Black wall (Mur noir) Site geoposition: 48°30'18.39"N 64°09'24.88"W

Getting there: The cruise ferry to Parc national de l'Île-Bonaventure-et-du-Rocher-Percé will take you there

Interest: Pre-Carboniferous pasement outcrop.



Interest:The world's largest accessible Northern Gannet colony. **Bonaventure East-facing** Cliffs (Falaises de Bonaventure) Site geoposition: 48°29'38.73"N 64°8'43 15"W Flevation 69 m

Getting there: Just follow the Colonies trail on Bonaventure Island or hop aboard the cruise ferry to Bonaventure

Vantage point: From cruise ferries going to Parc national de l'Île-Bonaventure-et-du-Rocher-Percé.



Sea Crow's Bay

(Baie des Corbeaux de mer) Site geoposition: 48°29'02.44"N 64°09'35.16"W

Getting there: The Chemin du Roi trail on Bonaventure Island will take you straight there. nterest: Bonaventure



conglomerate: a favorite of seabirds. Marigot's Bay (Baie des Marigots) Site geoposition: 48°29'1.32"N

64°9'42.41"W Getting there: Simply follow the Chemin du Roi trail on Bonaventure

Vantage point: From cruise ferries going to Parc national de l'Île-Bonaventure-et-du-Rocher-Percé. Interest: Tilted rock strata near which seals can be seen.

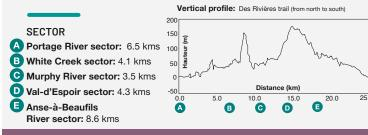
Pointe Saint-Pierre Trails

Pointe verte trail Getting there: Easy Type: Loop Round-trip distance: 2.1 kms Surface: Earthen, grass Pointe Saint-Pierre trail Getting there: Easy Type: Linear Round-trip distance: 500 m Surface: Field and gravel

Pointe Sainte-Plerre boasts meadows, forests and 10-metre-high cliffs along the shores of the Gaspé coast. A continuation of the Appalachian Mountain range, the area features a harsh landscape of exceptional natural diversity and dense stands of Maritime mixed forest. Since 2008, NCC has secured more than 149 acres (60 hectares) in the pointe Sainte-Pierre area.

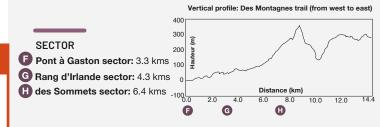
Des Rivières Trails

Stretching from Bridgeville to Anse-à-Beaufils, this trail covers 27 km. Varying in difficulty from easy to intermediate, the route holds wonderful discoveries in store for hikers. Whether you take the trail from beginning to end or only part of the way, the waterfall site alongside the trail to Rivière du Portage (also known as Rivière des Émeraudes) is definitely a must. Leaving the waterfall, the trail follows Ruisseau Blanc to Rivière Murphy and then along this river all the way to Val-d'Espoir. The last segment of the trail follows the banks of Rivière Anse-à-Beaufils to the fishing harbour.



Des Montagnes Trails

Starting from Anse-à-Beaufils, this 14-km trail follows Ruisseau de la Côte de la Fourche as far as Route d'Irlande, where the uphill climb begins. You will discover unparalleled viewpoints as, from summit to summit, you head into the mountains surrounding the village of Percé. Along the way, you'll encounter a few very steep cliffs, both uphill and down, so you'll have to be careful.



Des Rivières and Des Montagnes trails are managed by Ville de Percé. For information: info@perce.info or 1-855-782-5448

Trails : 💫 Sépaq Parc national de l'Île-Bonaventureet-du-Rocher-Percé'

Length 2.8 kms	Drop 135 m	Type Linear	Getting there Intermediate
3.5 kms	120 m	Linear	Intermediate
3.7 kms	90 m	Linear	Intermediate
4.7 kms	75 m	Linear	Intermediate
	2.8 kms 3.5 kms 3.7 kms	2.8 kms 135 m 3.5 kms 120 m 3.7 kms 90 m	2.8 kms 135 m Linear 3.5 kms 120 m Linear 3.7 kms 90 m Linear

The trails wind their way through various natural habitats: meadows, wildlands, mixed-wood and boreal forests, peat bogs, beaches, cliffs and moss and lichen covered slopes. The island is home to over 500 species of plants, including Arctic-Alpine plants. The trails all lead to the famous Northern Gannet colony, by far the largest in North America. You can also observe close to 250 000 cliff-nesting seabirds, including guillemots and small penguins. Nearby, an observation tower offers an unobstructed view of whales out in the open sea. The simply breathtaking chemin du Roy trail skirts along the cliff tops, then runs back down through Baie des Marigots, where you can admire completely restored ancestral homes surrounded by magnificent landscapes. Crabs and starfish can be found along the shoreline, while seals and dolphins are often spotted a little further out to sea.

*Entrance fees and park rules apply throughout the park.

Grand Percé's trails and geosites Coordinates Belle-Anse 1 : N48°34'05" W64°18'27" Pointe Saint-Pierre 2 : N48°34'34" W64°20'58" Barachois 3: N48°34'16" W64°22'05" 4: N48°33'01" W64°21'35" 5 : N48°31'50" W64°21'57" Saint-Pierre 6: N48°31'30" W64°21'50" 7 : N48°30'44" W64°21'18" 8: N48°30'17" W64°22'40" 9 : N48°29'42" W64°20'38" 10: N48°29'17" W64°19'55' 11: N48°28'28" W64°18'56" ANATURE CONSEDURE 12: N48°29'40" W64°18'38" 13: N48°30'37" W64°18'43" CANADA 14: N48°31'08" W64°17'04 15 : N48°31'25" W64°17'09" Bridgeville 16: N48°30'51" W64°15'24" Vantage point Washrooms Parc national de l'Île-Bonaventureet-du-Rocher-Percé visitor centre Geopark entrance Tourist information office 1 Shelter Coin-du-Banc Parking lot Lemieux Road Unpaved road Watercourse Cannes-de-Roches HH Railroad Percé Sépaq Parc national de l'Île-Bonaventureet-du-Rocher-Percé land sector Anse-à-Beaufils 500 1000 6000 metres